





Esri Indonesia Petroleum User Group





Emerging Technologies in GIS for Petroleum Industry

M Ramdhani Fajri

Solution Specialist





Agenda

- 1 Innovation in ArcGIS
- 2 ArcGIS as an Internet of Things (IoT) Platform
- 3 Machine Learning in ArcGIS
- 4 Augmented Reality





Innovation in ArcGIS

What Is GIS Today?

A System for Managing, Analyzing, and Applying Geographic Information

. . . and Solving

Problems Holistically

Integration

Leveraging Location . . . and Technology

Communication

... Maps and Visualization

Analytics

Geographic Sciences and Modeling







A Platform for Organizations . . . and Society

GIS is Advancing Rapidly

Advancing data models, workflows, and tools





Industry Models

Utility Network PPDM

Pipeline Referencing

PODS

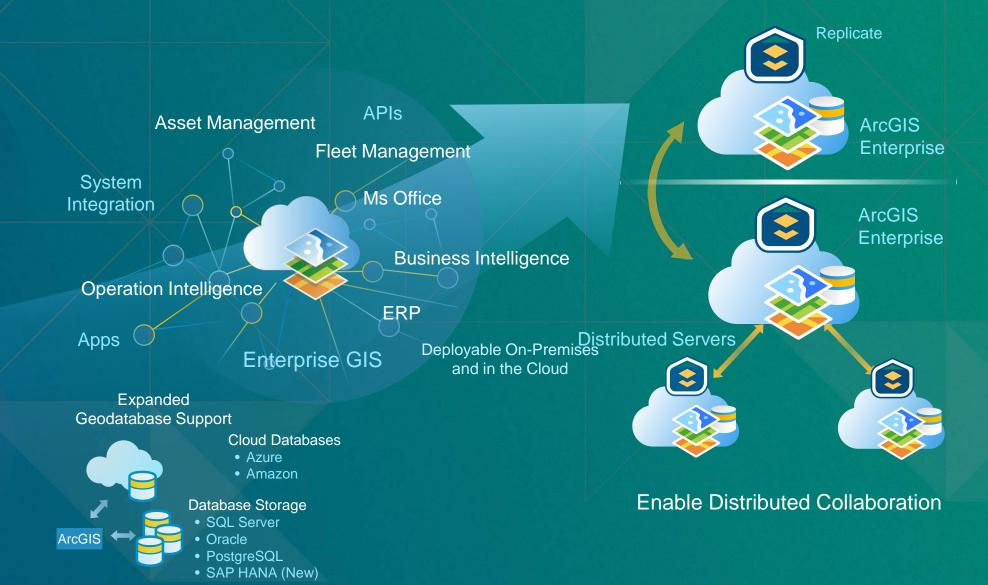
BIM

UPDM

IHS Kingdom CAD Petrel Landmark



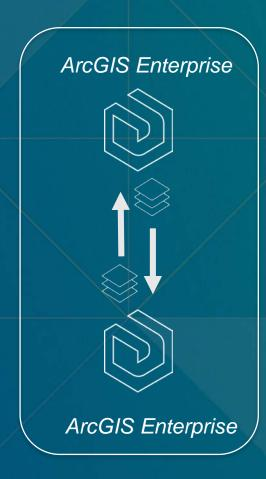
Geodatabase



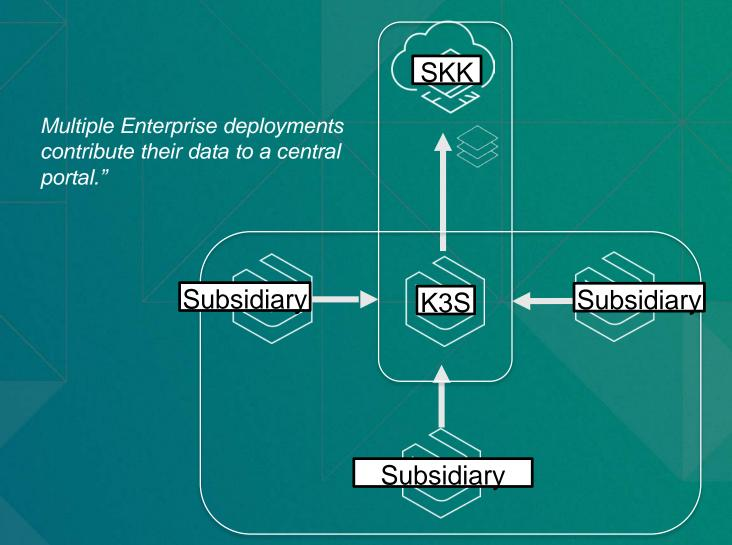
Common Patterns







One to one



Geo-enable the 4th Industrial Revolution





Interconnected Information, Processes, and Workflows All Happening at the Same Time **Real-Time Monitoring Advanced Modeling** Geospatial Al Internet **Smart Devices** Internet of Things Machine Learning **Predictive Analytics** Geospatial Solutions Autonomous Vehicles Big Data **Cloud Computing** SaaS Creating Smart, **Data-Driven Analytics** Location Intelligence **Dynamic Organizations** Efficiency and Collaboration **Open Data Access** Distributed Architecture and Transparency

Using the Power of Location to Integrate Everything





ArcGIS as an Internet of Things (IoT) Platform

Internet of Things (IoT)

Environment

temperature

skkmigas



enabling geospatial insights with your IoT

gases

co2

nitrates

Public Safety

surveillance

lighting

fire

Buildings

occupancy counts

police

humidity

Weather

warnings earthquakes precipitation icy conditions

atmospheric pressure pesticides electror rain gauges wa

water quality

oressure radiation electromagnetic feedback water level gauges

air quality

Airports

flight status queues plane location runway status

Connected Cars

autonomous driving traffic conditions holes parking meters road conditions slippery areas

network improvements

Internet of <u>your</u> Things

Transit

buses taxis rail trains crowds

People

health monitoring social activity

Public Health hospitals ambulances

Energy Usage electricity gas smart meters

comonly gas small meters

City Workers

hvac

sanitation snow plows

Telecommunications

cell phone signals dropped calls



ingest, store, analyze, visualize

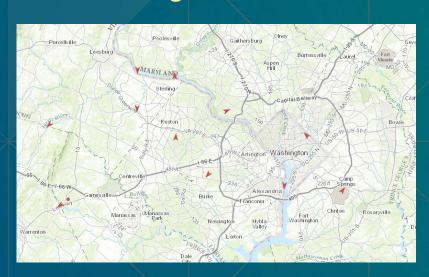
Real-Time Data in Petroleum

Observations whose location and attributes change over time





Things that Move



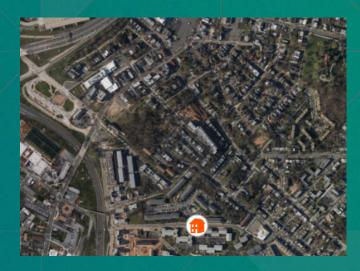
- Vessel
- Vehicles
- Trucks
- Oil spill trajectory
- Mobile app

Stationary Sensors



- Well
- Valve
- Pipeline
- Weather stations

Things that Just Happen



- Accidents
- Oil spill
- Pipe leak

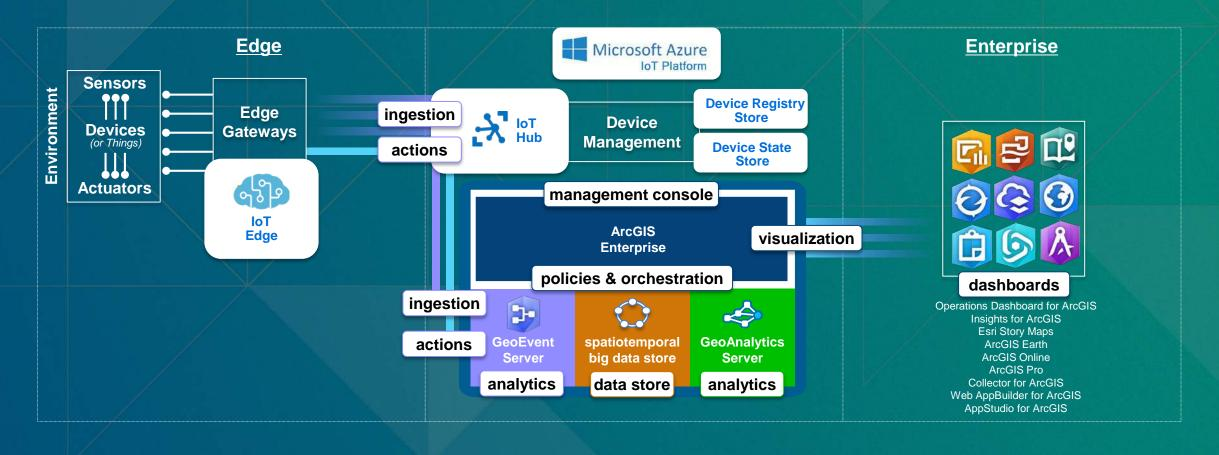
ArcGIS as an IoT Platform

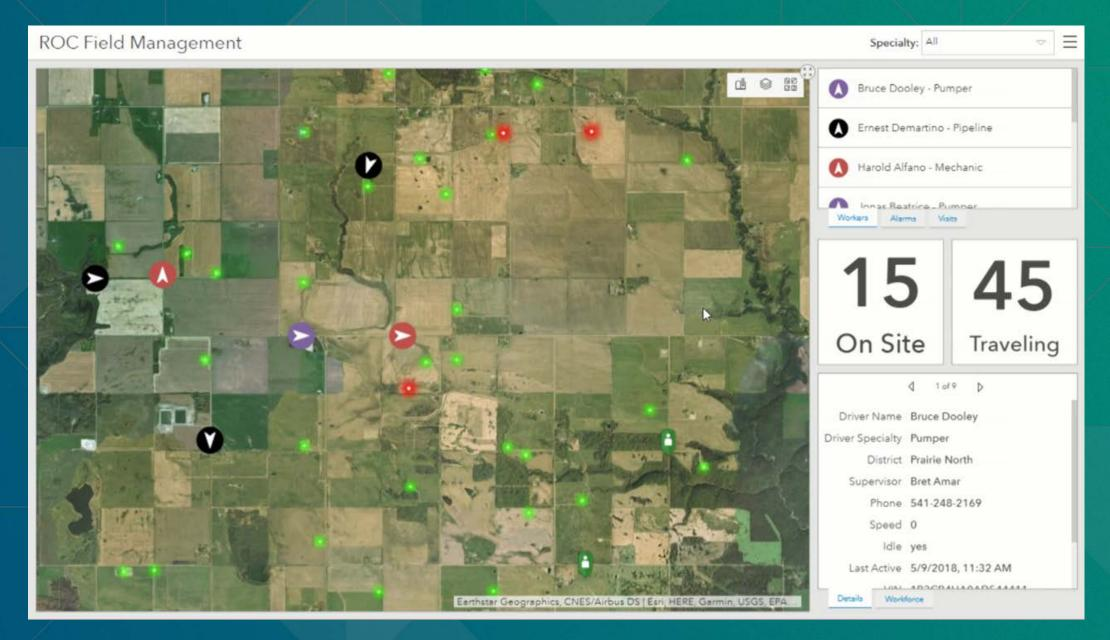




enabling geospatial insights with your IoT solution

- The Edge of an IoT broadcasts into an IoT platform such as Azure IoT.
- The IoT platform integrates with ArcGIS to expand it's capabilities with spatiotemporal analytics, visualization & dashboards.



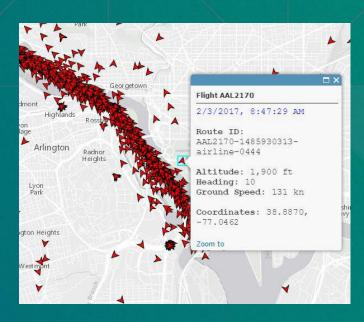


Spatiotemporal big data store

- Visualization of observation data
- Map & Feature Services that make use data in the spatiotemporal store enable you to:
 - visualize on-the-fly aggregations of data
 - perform exploratory queries over any combination of space, time and attributes
 - switch visualization from aggregations to raw features
 - inspect feature level attributes while in aggregation or raw feature views
 - replay via a time-slider historic observations in aggregation or raw feature views







Machine Learning in GIS

What is Machine Learning?

Data-driven algorithms and techniques that automate **prediction**, **classification** and **clustering** of data

Traditional Machine Learning

- Useful to solve a wide range of spatial problems
- Geography often acts as the 'key' for disparate data

Spatial Machine Learning

- Incorporate geography in their computation
- Shape, density, contiguity, spatial distribution, or proximity

Computationally Intensive

 Esri's continued advancements in storage and both parallel and distributed computing make solving problems at the intersection of ML and GIS increasingly possible

ArcGIS has Machine Learning Tools

Classification

The process of deciding to which category an object should be assigned based on a training dat Maximum Likelihood Classification

- Random Trees
- Support Vector Machine







Clustering


The grouping of observations based on similarities of values or locations

- Multivariate Clustering
- Density-based Clustering
 Hot Sp
- Image Segmentation
- Hot Spot Analysis
- Cluster and Outlier Analysis
- Space Time Pattern Mining
- Spatially Constrained Multivariate Clustering

Prediction

Using the known to estimate the unknown

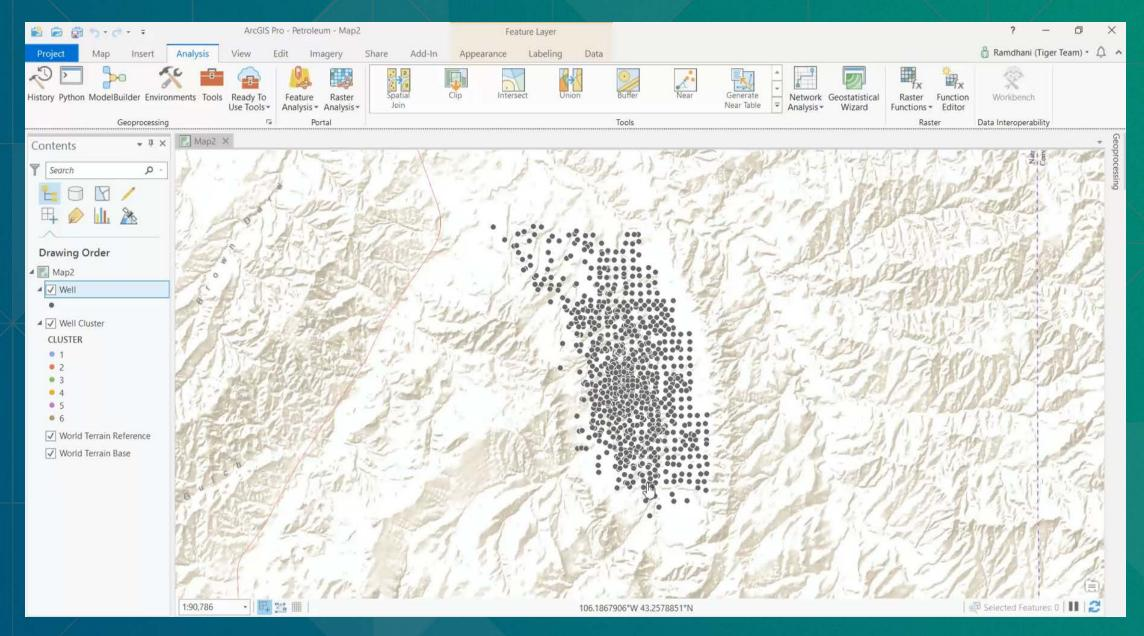
- Empirical Bayesian Kriging
- Areal Interpolation
- EBK Regression Prediction
- Ordinary Least Squares Regression and Exploratory Regression
- Geographically Weighted Regression

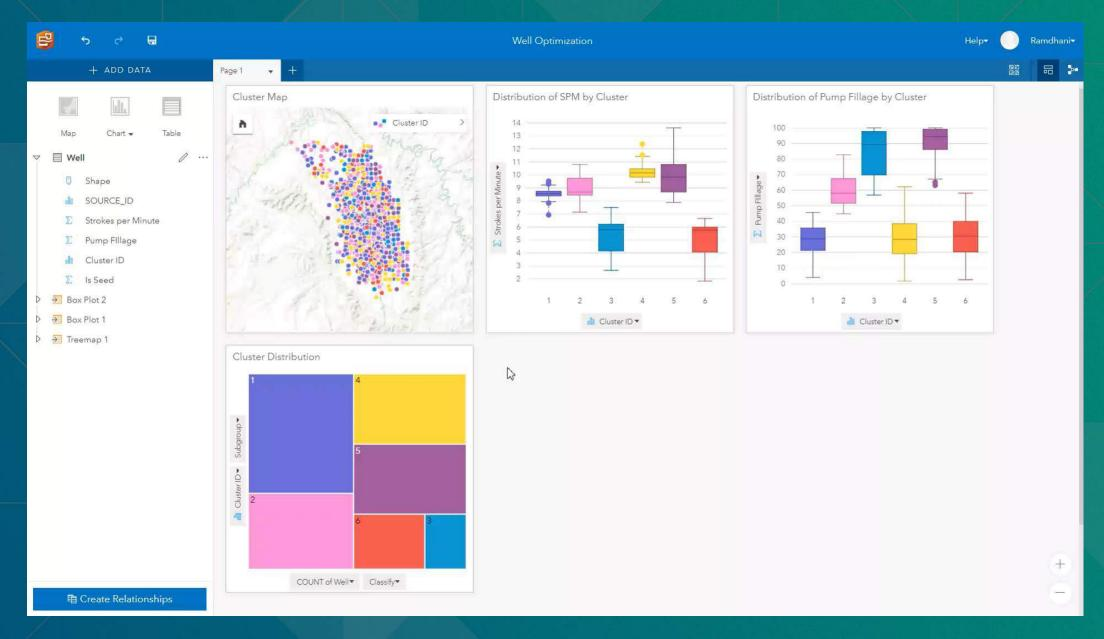












Integrating Deep Learning with ArcGIS

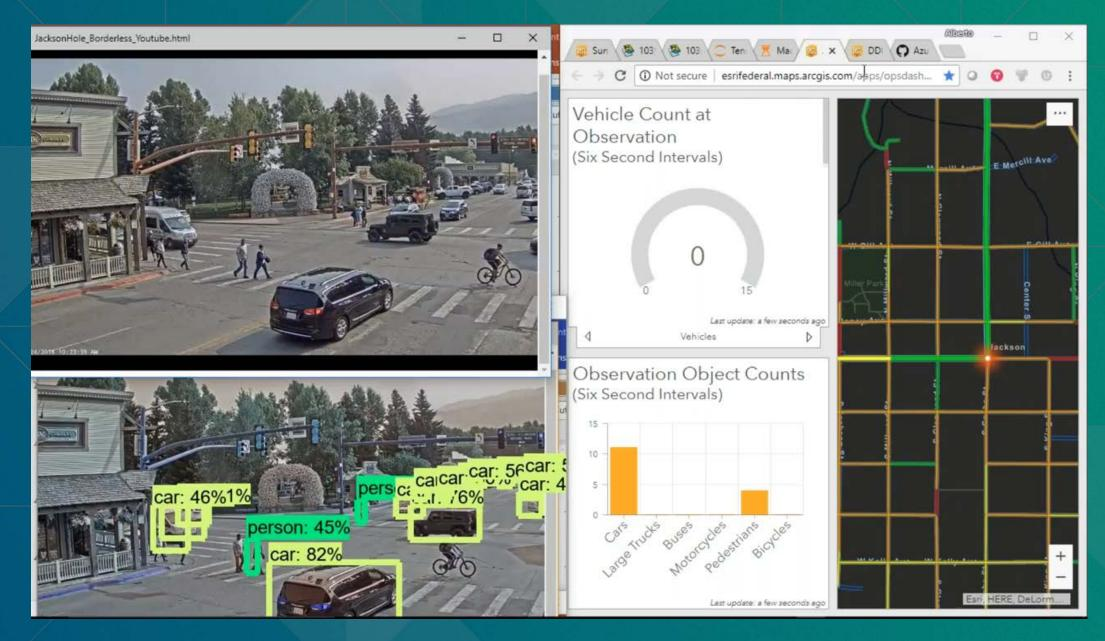


Object Detection Using Drone Imagery





Geoprocessing Export Training Data For Deep Learning Parameters Environments		* 1 ×
		≡
Output Folder		
Chips		
Input Feature Class Or Classifi	ad Parter	
Pool bounding boxes		
Image Format		
JPEG format		
Tile Size X		224
Tile Size Y		224
Stride X		112
Stride Y		112
Output No Feature Tiles	11	
Meta Data Format		
PASCAL Visual Object Classes	\$	•
Start Index		0
		Run (Þ)



Augmented Reality

Minimizing Disruptions

FEBRUARY 19, 2016 | 07:00 AM

Worker dies in pipeline accident, PUC steps up calls for reform

Susan Phillips 🕀



In this April 17, 2014 photo, workers build a gas pipeline in Harmony, Pa.



"See" your asset where you cannot see



Underground assets: pipes, valves, holes ...

Inspect your asset better Increase Safety, Easy Maintenance

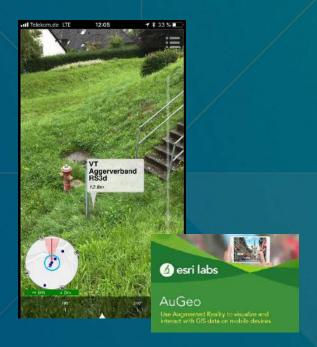


Augmented Reality / Virtual Reality Solution

Ready-to-Use Apps

AuGeo

- Augmented reality
- Compatible with point data only (currently)



ArcGIS 360 VR


- Virtual reality
- Data generated with CityEngine
- Samsung Gear (Oculus App)

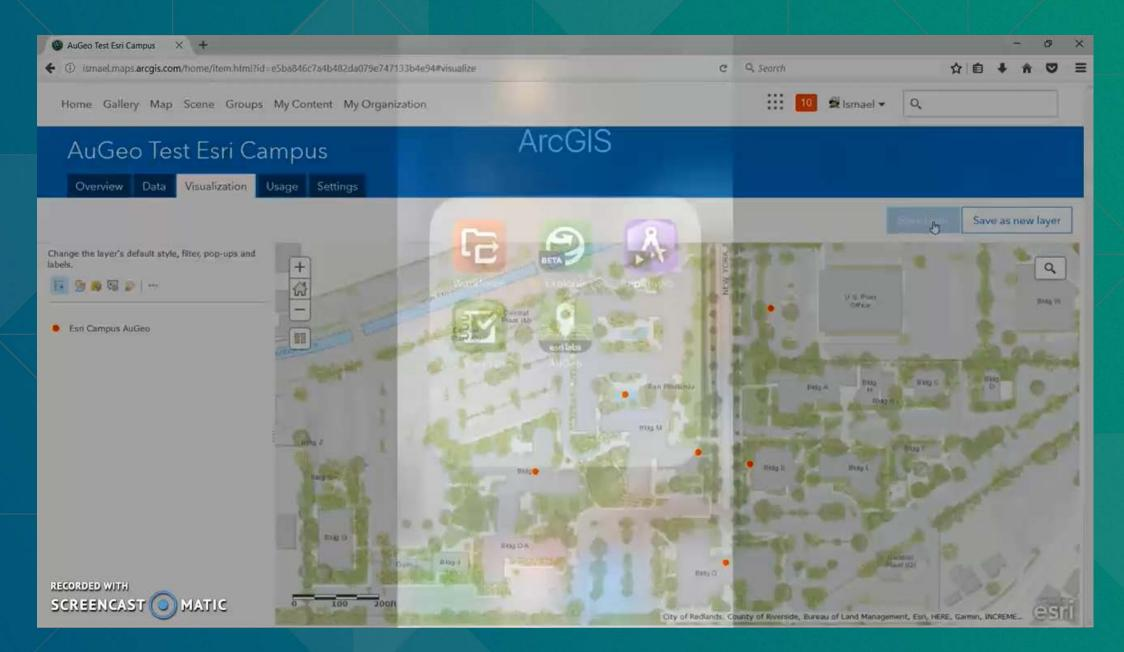


Developer Sources

ArcGIS Runtime SDK (beta)

- VR/AR
- iOS, Android, .NET
- Point, line, polygon





esri Indonesia